Environmental and Consenting Barriers to Developing Floating Wind Farms Including Innovative Solutions

December 2016









Contents

| Executive Summary | 3 |
|---|----|
| Acknowledgments | 4 |
| Background | 6 |
| Workshop programme and attendees | 7 |
| Workshop Outputs | 8 |
| General comments and observations | 8 |
| Synthesis of discussion points | 9 |
| Summary of the main issues identified including Technology Innovation and Research and Development needed | 15 |
| General comments and observations | 20 |
| Appendix 1: Workshop Attendees | 24 |
| Appendix 2: Programme and Questions | 25 |
| Appendix 3: Presentations | 28 |

Executive Summary

Predicting and understanding the significance of the environmental consequences of any novel technology deployed into the marine system, often drives development and innovation in methods, tools and models to allow measurement and prediction of environmental impacts. The environmental science sector however, has historically suffered from low levels of investment to allow improvements in the necessary environmental technologies. Consequently, wherever possible, a reductive approach has been applied to attempt mitigation of project scale impacts. through sustainable engineering design. Nevertheless, the challenge of equipping regulators, their advisors and consultants to industry with adequate methods, tools and models still remains - and so the earlier the issues and needs can be identified, the more likely it is that costs and risks to first movers can be minimised.

NERC recognises the importance of innovating and translating recent and historical marine research science to support decision making in the development of the offshore renewable energy sector - and the evolution of technologies to support these processes is now regarded as an essential route to reduce the costs of environmental characterisation over large geographical areas, impact prediction and long term environmental monitoring at development sites. At the present time, several floating wind demonstration projects are in development in the UK, and so this workshop, focussed on the environmental consenting barriers to developing floating wind, assembled a group of individuals with significant experience of the offshore renewable energy sector, from industry, regulatory, nature conservation, research and consultancy sectors, to discuss the innovation / translational R&D needed to support the development of the Floating Wind sector going forward.

It was clear from subsequent outputs of the workshop, that the necessary research science capability and advisory expertise is present within the UK marine science community, to prioritise and take forward the required R&D, and that a substantial proportion of the requirements identified, can be developed as result of translating (applying / adapting) existing science. However, the particular needs of floating wind - ultimately destined for deeper water further offshore - will require innovation across a number of environmental receptors / predictive methods in order to reduce the costs and risks of site development in the longer term.

Acknowledgments

The workshop which led to the production of this report could not have taken place were it not for the generous support from the Scottish Government in providing a venue, then assistance with planning and logistics.

We would also like to extend our thanks to those who helped to develop the workshop programme notably, Rhodri James and Angus Vantoch-Wood at the Carbon Trust and Cian Conroy of the ORE Catapult. We are obviously indebted to all those who participated on the day and who gave generously of their time to help us produce this report. Finally none of this would have been possible without support from NERC in funding this workshop.

This report is for information and a record of the workshop discussion, and is not a recommendation document for NERC or other supporters. The content of this report reflects the contributions of each participant. The wording and emphasis is that of the authors and may not reflect the views of the delegates or of the workshop funders.



Background

The UK potentially has a significant opportunity to continue its leading role in offshore wind farm development by progressing with the commercialisation of floating wind. Floating foundations for wind turbines are seen as a solution to deploying in waters too deep for traditional foundations, or where the seabed is unsuitable for fixed foundations, and, a potential solution for accessing higher wind speeds further offshore remote from some stakeholder concerns. Demonstrator projects are in development in the UK and overseas waters, with the aim of deploying full scale commercial farms of floating wind farms in the near future.

Over the past five years, our understanding of the interactions between offshore renewable technologies (fixed wind turbines, wave and tidal devices) and environmental receptors has grown rapidly, and much of this information can be directly applied to predict the likely consequences of deploying floating wind structures offshore. However, there are also different and emerging environmental considerations specific to floating wind turbines, which need to be tackled, and early engagement over the issues will be beneficial for both industry and regulators especially where innovation, R&D is needed.

With this in mind, NERC, ARUP, the Carbon Trust, the ORE Catapult and the Scottish Government worked collaboratively to organise and deliver a workshop to identify environmental or consenting considerations which constitute barriers and risks to the industry, as well as identify innovative solutions.

The specific aims of the workshop were therefore to:

- Identify the main consenting and environmental risks/barriers to the development of floating offshore wind farms at a demonstration and commercial scale
- Identify the innovation and translational R&D needed to streamline and de risk planning, environmental consenting and post consent monitoring for floating wind,

This report summarises the outputs of the workshop and provides a synthesis of the information generated, with interpretation and recommendations for future action.

Workshop programme and attendees

The workshop took place on May 20th 2016 at Victoria Quay, Edinburgh by kind invitation of the Scottish Government. Individuals and organisations were invited to the workshop on the basis of their recent experience from the offshore renewables sector – either in environmental consenting or from innovation / R&D sectors, or because of their recent experience in taking forward a floating wind project – either from the industry / technology developer or regulatory perspective. It was therefore attended by stakeholders from a broad spectrum of organisations (see Appendix 1).

The agenda for the day included a series of talks to set the scene, beginning with Rhodri James of the Carbon Trust and Cian Conroy of ORE Catapult (OREC) who provided an overview of the status of technology, the different types of technology, implications for deployment, operation and maintenance.

An overview of consenting, environmental and stakeholder issues was then provided by Angus Vantoch-Wood of the Carbon Trust and Zoë Crutchfield from Arup. Ian Davies from Marine Scotland Science provided insights into anticipated issues and research needs for floating foundations, and highlighted where experience may allow us to rule out issues which are unlikely to apply to floating wind technologies. John Watt of the Scottish Fishermen's Federation (SFF) described the complexities of the Scottish Fishing Industry, and highlighted the concerns over how we collectively manage the use of our seabed to allow sustainable use by different sectors including both the fishing and floating wind industries. Richard Trueman of Hartley Anderson provided an overview of the DECC Strategic Environmental Assessment (SEA) process, which includes plans for floating wind in the most recent programme assessed.

Finally, with focus on funding research and development, Sarah Keynes of NERC described the role of the NERC Innovation team and funding opportunities for translation of environmental science research in collaboration with industry, whilst Annie Linley presented examples of successful NERC projects recently completed in the marine renewable sector, to illustrate the impact of collaborative projects taken forward with innovation / translational science funding.

The full programme with details of questions posed and facilitated round table sessions together with guidance issued to facilitators is reproduced in Appendix 2.

Workshop Outputs

General comments and observations

Although specific R&D issues in relation to floating wind were identified, there is already a significant body of R&D related to other offshore renewable sub sectors which can be extrapolated, re-interpreted and further translated to support development of best practice for floating wind. Prior to commencing new research, translation from existing evidence bases should be fully investigated.

There are a number of inaccurate assumptions in relation to existing floating wind technologies from industry, regulators and stakeholders, including those which are the subject of demonstration projects. Better communication of the nature and potential impacts of the technology is needed across the board.

A continuing theme across workshops is that a major effort is required to promote data sharing in relation to the whole range of marine infrastructure projects (i.e. including O&G, shipping, subsea technologies) - to ensure that the best use of existing information is possible for planning and consenting purposes. Existing data sharing initiatives need to be better communicated.

There is a requirement for regular updates of R&D outcomes and sharing of evidence in relation to environmental and consenting impacts and risks. Those risks or impacts initially perceived as important but by evidence collected or general consensus considered to be non-significant in EIA terms, should be 'retired' to avoid the need for redundant or disproportionate data collection. This should be further considered during scoping stages of EIAs.

Further effort to develop environmental technologies for characterising environmental receptors, then monitoring post deployment, remains a significant challenge, but will be essential to drive down costs and risks of environmental/ stakeholder aspects of consenting. Industry and stakeholders need to collectively ensure that advances and innovations in technology including methodologies and models can be incorporated into EIA. This may require comparative studies to provide evidence and avoid further use of out dated or redundant methods.

Synthesis of discussion points

Ornithology

Baseline Data Collection: Many participants pointed to the very high cost of aerial bird surveys and the need to continue innovating for this purpose through radar, satellite applications and automated data processing methods given the likely continuing requirements for higher resolution data further offshore in the longer term. The lack of night time information is also considered an important deficiency in understanding the full extent of impacts on birds.

Impact Assessment: Population consequences of potential displacement and barrier effects were generally considered to be similar to fixed wind, however the consequences of a floating moving platform, (used by some floating wind technologies), on bird behaviour may vary with different species. There is a suite of models currently used for predicting displacement and concerns were raised as to whether these were fit for purpose. Post deployment monitoring at existing fixed wind farms is delivering useful understanding of displacement and/or barrier effects, however these tend to be localised and specific to named bird species. There was general agreement that collision risk modelling for floating wind should be improved by developing a version of the Collision Risk Model (CRM) which takes into account the possible vertical movement and rotation of a floating wind platform, although the extent to which this is an issue, would need to be considered on a case by case basis, as movement can be insignificant in some technology designs. Within EIAs, consideration should also be given to the possibility of birds using floating foundations for roosting or increased feeding. This interaction with the possible Fish Aggregation Device (FAD) effect may be potentially significant for some species in combination with higher collision risk.



Marine Mammals

Impact Assessment: One of the most challenging issues associated with fixed wind, namely that of noise associated with piling offshore, may be entirely removed as result of adopting floating wind technology. Although some technology options include pin piles and helical technologies, these are unlikely to produce significant amounts of underwater noise compared to piling of fixed jackets or monopiles. There is a supposition that the use of mooring lines have resulted in snapping or vibrating noises underwater, and this needs to be further investigated and information shared for future developments.

The risk of entanglement in suspended cables and moorings lines has been a risk already investigated through an expert report SNH commissioned in relation to renewable energy^[1]. The report concluded that 'Moorings such as those proposed for MRE [Marine Renewable Energy] devices will likely pose a relatively modest risk in terms of entanglement for most marine megafauna, particularly when compared to risk posed by fisheries. Nevertheless, some circumstances were identified where moorings associated with MRE devices could potentially pose a risk, particularly, 1) in cases involving large baleen whales and, 2) if derelict fishing gears become attached to the mooring, thereby posing an entanglement risk for a wide range of species (including fish and diving seabirds)'.

The risk of entanglement of marine mammals at floating wind installations would need to be assessed – especially as individual test sites and pilot deployments are scaled up to arrays of devices. These multiple platform installations will inevitably affect larger sea areas with footprints incorporating a potentially significant amount of suspended cables and mooring lines. The cumulative effect of these factors and the prospect of other at sea activities, would also need to be considered. Predicting the consequences of displacement of mammals from breeding / feeding areas within or adjacent to floating wind array footprints, also remains a challenge for fixed wind, wave and tidal energy. This is not only from the array footprints themselves, but as a result of interaction with other at sea activities. which cumulatively impact upon the habitat available for all species of marine mammal in UK waters. Whilst development of population level impact models for marine mammals is progressing, for instance, the interim Population Consequences of Displacement (PCoD) model^[2], further work is required to ensure the robustness of baseline data used in the models. and with regard to assumptions on aspects of marine mammal life cycles which impact upon the population structure of species.



[1] Understanding the potential for marine megafauna entanglement risk from marine renewable energy developments http://www.snh.org.uk/pdfs/publications/commissioned_reports/791.pdf)

[2] http://www.gov.scot/Topics/marine/science/MSInteractive/Themes/pcod

Fisheries

There was considerable discussion at the workshop as to the perceived benefits, or not, of floating wind structures acting as Fish Aggregation Devices (FADs). Some perceive this as a positive impact, considering that limiting fishing in areas may create a 'safe zone' for fish (eg. juveniles may avoid predation and increase recruitment into fishery), whilst others commented that aggregating fish in one area close to a platform may increase the risk of being caught. Generally, it was agreed that further research into understanding how significant the effect of aggregating fish is and potential impacts, both good and bad, of any aggregation would be useful to inform discussions on exclusion of fishing opportunity by floating wind development and subsequent negotiation of compensation.

One difference raised in relation to fixed foundations versus floating technologies, was the potential for Electro-Magnetic Fields (EMF) to be generated from cables within the water column. Unlike conventional offshore wind, whilst export cables would still be buried, floating foundations require a cable to be deployed within the water column. A fuller understanding of potential for these cables to produce EMF fields and evidence to assess potential impacts upon electro-sensitive species may be required as floating wind expands.

Benthos

The main potential for impacting upon the seabed and thus benthos, is through use of anchors and anchor chains. Although it would be better to avoid sensitive benthic communities altogether, where important or protected benthic habitats are present in potential development areas, the micro-siting of anchors and moorings systems to minimise impacts on benthos may be a useful mitigation tool. This requires that industry is able to characterise the seabed more cost effectively and in a timely manner, for instance closer to construction windows.

This is especially relevant in deeper water habitats, largely unexplored to date, to ensure early detection of important communities which may require additional management measures. It is also possible that the use of novel anchoring technologies with very low surface expression and vertical axes may be a mitigation option at some development sites.



Brittlestar Beds © Mainstream Renewable Power

Commercial Fisheries

There was a general consensus that there is a need to recognise that there are some sea areas which are very good for fishing, which may have potential for floating wind. However a great deal could be done to mitigate the potential negative consequences of resource conflicts and build benefits for both sectors through closer communication and better understanding of the issues on both sides. This was highlighted by the interest in the talk by SFF explaining different fishing methods used around the UK Continental Shelf (UKCS) and the attendees who expressed how they had 'learnt a lot' just from this one presentation.

A key take home message from the workshop was that when floating wind developers are seeking a suitable development site, they should engage as early as possible with the MMO / Marine Scotland and local planning authorities as well as with the commercial fisheries sector, to ensure consultation and identification of constraints has been undertaken prior to settling on a particular site. This can achieve a great deal in terms of avoiding conflict in the early stages of a project and in building a constructive relationship between the developer and fishermen, and ultimately in facilitating co-existence and avoiding conflict in the longer term.

Other ideas to improve site selection included increasing the use of Vessel Monitoring System (VMS) data in terms of availability for all to use, ensuring confidentiality and temporal resolution issues are managed. This could also be tied into increased use of heat maps for fishing activity and further education of how commercial fisheries data is interpreted and used by industry. Within the group, concern was raised as to the processes followed by Government and the Crown Estate to decide on development areas and for leasing rounds. It was generally agreed that better quality socio-economic information needs to be integrated at all stages of marine planning, and SEA. It was also suggested that more robust and universally agreed methodologies for socio-economic impact analysis for EIA should be further investigated and that any research should take into account changes to the EIA Directive which should be in place by May 2017^[3].

One issue raised, linked to mooring lines, is the potential risk of ghost nets becoming attached to mooring lines and the impact of this on fish and marine mammal species. However, there were no known instances of this having occurred in relation to mooring systems from other technology sectors reported at the workshop (See Marine Mammals for further details).



Military and Aviation

It was recognised that the MoD and aviation sectors are both significant stakeholders to engage at an early stage of site development. However, many participants reported that engagement with the military has often been challenging for renewable energy developers in UK waters, apparently this is the result of the lack of resources within the relevant departments to deal with enquiries. In comparison with the military sector involvement in US, French or Australia market, the UK military is perceived as a serious barrier to development of renewables. Co-investment and collaboration with military bases has been a highly significant force for innovation and sharing of expertise in other countries. For instance, Open Hydro and DCNS, Carnegie and Australia naval school, Fred. Olsen and US engineers.

One potential issue identified for some floating wind foundations is whether foundations which allow for movement up and down vertically, will impact upon radar in a different ways to fixed foundations.



Civil Aviation Authority © Arup


Marine Planning

There was discussion in several groups regarding the need for a 'hierarchy of decision making' to underpin marine planning. Given the shift in economic footprint offshore and increasingly intensive use of the marine environment, traditional activities such as fishing have to co-exist with other sectors. Workshop attendees raised concerns that commercial fisheries may be dependent on exploiting a localised natural resource, and the siting and development of new renewable energy installations needs to be underpinned by clear, marine planning policy and guidance from government, to assist developers and the commercial fishing industry.

Workshop attendees raised concerns as to the level of strategic planning for energy at the UK wide scale as a significant risk for marine energy development overall. In specific reference to floating wind, participants highlighted the importance of including grid and storage issues in future SEAs, as this information is needed to increase the effectiveness of decision making.

Concern was expressed regarding the lack of 'future proofing' in relation to marine planning and climate change, which applies to all natural resource based sectors including renewable energy, fishing and marine conservation. Although fishing activity is likely to move in response to climate change as new stocks appear in the south, a renewables installation is unlikely to be adversely affected over its 25year life time and cannot change boundaries once installed. On the other hand, the boundaries of marine conservation areas (and associated management measures) may need to move to respond to both localised and/or wider climate change driven changes. Workshop attendees were concerned that the MaRS planning tool currently used by The Crown Estate and Marine Scotland lacks integration of the full range of socio-cultural factors (for e.g. aesthetic impacts) and in comparison with other EU countries (i.e. Denmark), floating wind farm developers carry a significant burden of risk in the early stages of planning especially when marine planning fails to reach robust, evidence based conclusions.

Workshop attendees highlighted that a key issue is the collection and use of good quality science to inform the planning processes including better use of historical data and results of monitoring programmes. This is especially significant given limitation and priorities for public sector investment in monitoring baseline conditions in the current economic climate. However, workshop attendees acknowledged that industry and government bodies need to deal with the 'here and now' and so optimise the use of baseline information and impact assessment evidence that we have available to us today.



Floatgen Construction Site © Ideol Offshore

Environmental and Consenting Barriers: Summary of the main issues identified including Technology Innovation and Research and Development needed

| Environmental And Consenting Barrier Identified By Workshop Attendees | Need | Innovation, Research & Development |
|--|---|---|
| Ornithology | | |
| Population level consequences of displacement / barriers to movement as result of FW array deployment plus supporting infrastructure | Need: Evidence to support, and further improvements in methods, and technology developments to reduce uncertainty of impact prediction. | Development of radar and remote sensing, for more cost effective monitoring, |
| Cumulative Impact Assessment (CIA) Scaling single turbine and floating | Need: CIA research including pre, during and post development monitoring. | Remote sensing, more cost effective monitoring, |
| wind demonstration sites to arrays and interactions with other offshore sectors. | Need: Standardised CIA process or model clear for both developers and decision makers to ensure a robust assessment is completed at EIA stage. | Watching brief – DEFRA and OSPAR work underway |
| Collision Risk Modelling (CRM) General concern was raised as to how either the Band Model could be further enhanced or whether a completely new model, if appropriate, should be developed. | Need: Development and recalibration of CRM specifically for FW platforms Either development of the existing Band Model or a well evidenced and researched new model to take into account the following: Addition of sensitivity analysis for dealing with uncertainty Vertical movement and rotation of FW platform and ultimately larger swept area of turbine blades. Avoidance behaviour may be different for some species at FW platforms Increasing bird activity in wind farm resulting from opportunity to rest on platforms may result in higher collision risk during operation. Review suitability of CRM for assessing collision risk for potentially affected species for fly through vs resting within FW array. Need: Guidance in the use and presentation of material by both regulators and developers. Development of guidance to ensure improvement towards correct application and data gathering | Development of CRM Modelling More cost effective monitoring including remote sensing to improve the confidence in modelled results. |
| Bird movements & activity at ports During assembly and maintenance of floating wind structures interaction with the port and surrounding environment. Tow in and out of large structures into ports | Worked up case studies to facilitate applications Review suitability current methods / models for assessing impacts on birds in port environment | Review will determine requirements |
| Surveys Workshop attendees raised concerns over the high cost of ornithological surveys in comparison to other industries especially at the demonstration scale. Development of cost effective monitoring in offshore locations. | Need: Alternative survey techniques or better use of existing data. Need: Drive down the costs for surveys and improve data collected, applies equally to fixed wind and other industries. | Innovation and comparison of technologies needed including: Development of drones Novel remote sensing methods for enumeration of different sized birds in variety of habitats Autonomous detection methods. |

| Environmental And Consenting Barrier Identified By Workshop Attendees | Need | Innovation, Research & Development |
|--|---|--|
| Marine Mammals | | |
| Noise associated with pin piling / helical technologies needs to be evaluated for its significance for range of UK species | Need: Is this a research priority given comparisons to mono-piling a >3MW fixed wind turbine towers? Need: What evidence would be required to 'retire' an issue? | Further discussion with regulators and their advisors |
| Vibrating mooring lines / twisting snapping noises may be an issue at some sites depending on the species present and technology context | Need: Is this a research priority given comparisons to mono-piling a >3MW fixed wind turbine towers? | As above |
| Cumulative Impact Assessment: Consequences of displacement of feeding / breeding mammals from FW array sites – cumulative effect of displacement from other offshore sites / activities | Need: A more robust decision tool is required - particularly given the increasing activity offshore in renewable and other offshore sectors including O&G decommissioning (see ORJIPs) | Ideas included: Development of the PCoD model needs to deliver a functional and credible working model – building on the existing 'interim PCoD' model and recent advances in R&D |
| Risk of entanglement in suspended cables / mooring lines – including scaling up to FW arrays with multiple cables / mooring lines | Need: Establish if there is adequate understanding of behavioural responses to suspended cables and mooring lines associated with FW structures to 'retire' this issue? Need: Risk assessment method for in combination / interacting issues Does risk increase in extreme weather compounded by ghost fishing, and potentially interactions with other offshore sector activities? | |

| Fish | | |
|---|---|---|
| EMF's from high voltage mid water cables may impact health and behaviour of migratory fish | Need: Review of laboratory and evidence collection via field experiments plus observations of at risk species (such as elasmobranchs) | Remote sensing / tagging for evidence collection on fish responses |
| Cumulative impact Assessment of inter array / multiple cables – | Need: Review of environmental evidence in relation to cumulative effect of multiple cables and trenching best practice. Are burial depths adequate to protect elasmobranchs and deeper water species ? | Review will determine requirements |
| Implications of reef effect and /or FAD effects for different species and potential for mitigation of fisheries displacement | Better prediction of modelled outcomes and potential effects – including socio-economic dimension | Watching brief INSITE programme outputs – which may help to determine future requirements |
| Impact of displacement of migratory fish species and / or elasmobranchs from FW array development site and associated infrastructure | Evidence that tags currently in use are fit for purpose (eg. skates and rays vs salmon etc) return rate can be very low – tag detection methods in development. | Further evidence of R&D requirement needed |
| Underwater Noise - Fish species at risk in deeper FW site waters need to be identified and potential for noise impact assessed | Need: Collate information on deep water species at prospective sites for FW array development including what is known about their responses to noise | R&D requirements depending on review |

| Environmental And Consenting Barrier Identified By Workshop Attendees | Need | Innovation, Research & Development |
|---|---|--|
| Benthos | | |
| Characterisation of ground conditions is very costly – especially further offshore and in deeper water novel technologies (and analysis of data generated) | Need: Further automation to avoid high cost of data analysis and interpretation | Ideas included: Advances in AUV / ROV technologies and data analysis to allow cost effective epibenthic surveys in deeper water further offshore Better modelled geo profiles to support micro-siting of moorings, anchors systems |
| Impact of introducing concrete moorings /scour protection materials on benthic communities and identification of mitigation options | Need: Evidence gathering re technology – environment interactions – at other renewable sites – fixed wind. wave hub etc | Depending on outcome evidence gathering |

| Commercial Fisheries | | |
|--|---|--|
| Poor knowledge and sharing of innovative / constructive mitigation options for commercial fisheries | Need: Draw together case studies of best practice - successful negotiation, site selection, mitigation options Need: Develop mitigation options | Developments in innovative fishing gear or technology to allow fishing close to structures. |
| Socio-economic impact of fisheries displacement as result of FW array footprint Impact of fisheries exclusion on fish stocks –socio-economic consequences | Need: Standardisation of socio-economic assessment methods tailored for different fisheries (not a one size fits all) Need: Better models to predict impact of exclusion fishing from specified area on fish stocks and consequent spill over; need evidence from post deployment monitoring | Innovative approaches to collecting data and modelling socio-economic impact for different fisheries; Synergies with INSITE programme (decommissioning) & fixed wind research |
| Impact of reef effect on fisheries | Need: Assessment of potential significance of reef effect and whether understanding its longer term potential can feed into the fisheries – FW industry discussions constructively Better models for prediction of both environmental and | |
| | socio-economic effects | |
| Impact of other losses to fishing – snagging, entanglement, lost gear etc. | Need: Improved methods for mapping and sharing information on snagging. | Live discussions in FLOWW may help to identify more precise R&D |
| Compliance with exclusion agreements / provision of evidence for insurance claims etc. | (May be covered by use of Kingfisher Bulletin by FW industry). | needs |
| | Need: Status of AIS / VMS systems for tracking commercial fishing vessels | |

| Landscape / seascape | | |
|---|--|------------------------------|
| Not all FW sites will be remote locations offshore – possible visual impact of structures in deep water harbours | Need: Existing methodology for offshore visual impact could be adapted for FW offshore and onshore / dock side assembly locations. | Unlikely to need further R&D |

| Environmental And Consenting Barrier Identified By Workshop Attendees | Need | Innovation, Research & Development |
|--|---|---|
| Navigation and shipping | | |
| Search and rescue lanes need to be clearly delineated – with array design including optimum accepted spacing to allow appropriate traffic movements, whether routine or recovery | Need: Assess whether any special measures apply to floating wind not already covered by fixed wind – eg. mooring system fails - platform untethered; Guidance for fixed wind could be extended to incorporate floating wind | |
| Collision risk - maritime traffic movements in and adjacent to array footprint and along towing routes – depending on at sea / weather conditions, mitigation for mooring / ballast failures etc. Cumulative Impacts esp close to shorewhere higher density of shipping | Need: Guidance on what is required. Refer to guidance for O&G sub structures / fixed wind best practice guidance – Could existing guidance be extended to include floating wind ? Need: Emergency preparation for floating structures losing anchors | Depending on advice from MCA / Trinity House |

| Health and safety | | |
|--|--|--|
| Developers to consider the impact of increased activity associated with FW platform assembly / testing in port and resulting environmental impacts (e.g. noise etc.) | Standard development practice – will consider risks at all stages of the project development | |
| Consideration of vulnerability to accidents and whole range of at sea possibilities including the rescue of crew on structures offshore under extreme conditions | Standard development practice – will consider risks at all stages of the project development | |

| Structural integrity | | |
|---|--|--|
| Future proof FW to CC induced changes in weather events | Need: What weather conditions should be modelled as standard? | |
| Moorings / anchors / cable design and integrity – exposure in open water to extreme metocean conditions – damage limitation / survivability / longevity / parts replacement | Need: Large scale cross disciplinary projects to design out risks - technology – environment interactions | Encourage collaboration between technology and wave/tidal/wind industry to optimise energy generation |
| Biofouling / corrosion of FW infrastructure including moving parts can compromise functionality | Need: Effective and environmentally friendly treatment for biofouling | Continue to build on collaborative R&D with main coatings manufacturers |

| Environmental And Consenting Barrier Identified By Workshop Attendees | Need | Innovation, Research & Development |
|--|--|---|
| Energy extraction | | |
| Effect of wind energy extraction by FW arrays at local/regional scale on physical & biological processes | Need Effective Model Need: Data collection to inform model | Idea: • Extend existing Ecowatt project to include wind energy extraction |
| Wind / wave and tidal energy resource extraction for electricity generation and effect on whole system function | Need: More holistic approach to capturing costs and benefits to include environmental, social and economic aspects | |
| Inter-annual variability in resource – longer term considerations and future proofing for climate change | Need: Developers need to know that resource is reliable enough to guarantee returns on investment over the 25yr project horizon and potentially in the longer term | R&D to support future proofing required across all renewable sectors |

| Strategic Planning / Leasing | | |
|--|--|--|
| SEA Needs to further consider longer term resource needs of renewable based sectors | Implications of recent R&D needs to be integrated into marine planning | Further discussion needed regarding best route to achieve this |
| Lack of future proofing for climate change in marine plans & SEA | | |
| There is no 'Hierarchy of rights' for resource use planners to underpin decision making – (the commons vs demand driven). | Need: Clear guidance to support transparent decision making processes A possible 'think piece' to underpin marine planning – cost / effort of achieving lasting compromise between industries based on natural resources is becoming prohibitive | Guidance rather than R&D needed |
| Grid availability – Is there a national plan/strategy. If not, should there be one? | Need: Grid availability is a clear driver in being able to effectively plan marine renewables. Cross refer infrastructure planning commission recent priorities | |
| Storage – integrate current thinking on storage to national energy strategy and planning | Need: To ensure storage is fully considered when planning for energy demand/supply. | |
| Better information on prospective sites is needed to support planning and early stages of development – including 'soft' constraints, cable routes | Need: Improved planning up front to save developer costs, failed projects, public perception. Include soft constraints / grid availability layers into MaRS planning tool to support early scoping discussions re leasing sites | |
| Site selection – Should be a process of selecting the best technology for a particular location. Align existing data to allow technology selection/ prioritisation of device types at particular locations e.g i.e. TLP or semi-sub with limited anchor spread. may reduce overall footprint of array | Need: Better integration of historical baseline datasets via MEDIN / BODC – across research / industry sectors / government agencies | |

Conclusions and way forward

The following section provides a synthesis of the main planning, consenting and innovation needs to support development of floating wind identified in the workshop, with some suggestions as to how the needs might be addressed and taken forward.

Overarching issues relevant to all marine sectors

Improving data collection and sharing, impact assessment evidence and spatial planning is relevant to all marine sectors. Marine sectors are often managed by different devolved Governments or various Government Departments and this can mean it is not clear where the initiative or responsibility to facilitate progress in areas identified below should lie. However, this is not an excuse for lack of progress in such issues.

Marine planning – decisions / recommendations regarding sites for new infrastructure need to be future proofed for climate change, and underpinned by 'hierarchy of needs' reflecting national energy policy.

Development of models to allow population level consequences of mammals / birds / fish displacement / disturbance to be predicted for all renewable energy development sites including floating wind arrays, and their interactions with other marine sectors.

Identification of creative measures to facilitate co-existence and development of constructive / long term relationships which deliver benefits to both fisheries and renewables.

Cumulative impact assessment tools and methods need to be developed then standardised at to ensure appropriate trans-boundary cooperation / data collection and usable outcomes.

Synthesis of environmental impact evidence from relevant fixed wind, wave and oil and gas infrastructure components to inform consenting decisions for floating wind – guidance to assist consistent / transparent decision making.

Consequences of slow responses times and poor engagement on planning applications by MoD and resulting risk carried by developers.

Environmental knowledge gaps and innovation needs specific to floating windfarms

The following tasks are best progressed by industry or regulators and their advisors in collaboration with academics possibly using funds such as Innovation project or Follow on fund, / internships or commissioned through consultancies depending on the issue.

Review of Band CRM to assess suitability for floating wind. At a minimum this should assess the implication of vertical movement of the turbine blades on model out puts.

Review evidence in relation to entanglement and whether existing analysis recommendations are adequate to support decisions for floating wind.

Review of evidence on EMFs in terms of suspended cables in open water rather than buried.

Ghost fishing – review of prevalence and evidence base and potential to interact with mooring lines and cause entrapment on fish / mammals.

Prediction of the impact on fish and shellfish stocks of fisheries exclusion from array footprints and a quantification of spillover effect.

Synthesis of environmental impact evidence from relevant fixed wind, wave and oil and gas infrastructure components to inform consenting decisions for floating wind – guidance to assist consistent / transparent decision making.

Potential emerging / innovative technologies, models, methods and solutions

These issues may be addressed using different sources of innovation funding through the NERC and Innovate UK calls and / or jointly with the ORE and SATAPPS Catapults depending on the topic and availability of funding.

Review of remote sensing / airborne options for enumeration of birds is needed – then develop forward plan for strategic innovation needs - the high cost and extent / duration of bird surveys for FW demo projects is considered to be disproportionate.

Development of socio-economic modelling tool or method to quantify impact of fisheries displacement specific to different fisheries.

Assess suitability of AUVs for characterisation of benthic communities especially in deeper water offshore; compare cost and quality of data from AUV / ROV's – develop best practice.

Test and demonstrate AUVs with passive acoustic monitoring capability for mammal detection / mitigation during towing of FW platform to array site and deployment of supporting infrastructure.

Test ASVs / lidar for resource assessment at deeper water sites offshore – especially important to avoid high cost of installing met masts in deeper water.

Development and testing of hybrid acoustic systems for detecting avian collisions with turbine blades - this may be important at sensitive sites for named species.

Issues requiring cross disciplinary engagement of environmental scientists with engineers and economists

These issues in the main need well resourced projects and could potentially be taken forward in NERC / EPSRC / ESRC strategic science programme, or through Carbon trust OWA or in collaboration with ORE catapult where there is a distinctive innovation element. The issues need to be discussed further in future scoping workshops.

Metocean / hydrodynamic modellers and engineering design of all components of FW infrastructure – platform / moorings / anchor systems / cables etc – this is to ensure that environmental impacts are designed out of technology where ever possible.

Wind resource / atmospheric modellers and turbine / platform design engineers – to take account of extreme metocean conditions and optimise resource utilisation.

Geomorphologists / modellers and anchor / moorings design – to identify optimum seabed – anchor / mooring solutions and maximise survivability of FW rigs.

HVDC design and environmental impact – both open water and buried cables; methods for reducing cabling issues.

Turbine design (esp blades) and acousticians – methods for detecting fine scale cracks / structural failure – possibly combined with collision monitoring.

Resource assessment to FW array output – long term projections / inter-annual variability – refinement of these inputs to financial modelling.

Implication of reef effect / FADs for fisheries displacement mitigation – combined with cross sectoral engagement for more positive outcomes.

Impact of introducing concrete moorings /scour protection materials on benthic communities and identification of mitigation options.

The workshop attendees were unsure as to which organisation is best equipped to take forward the R&D / innovation to address the issues identified. However, coordination to ensure strategic focus on the most important priorities for the FW sector, and to minimise gaps and overlaps in R&D projects, will be essential to ensure cost effective use of resources.

Appendix 1: Workshop Attendees

| Sarah Keynes | NERC |
|---------------------|-----------------------------------|
| Sally Reid | NERC |
| Glenn Goodall | EPSRC |
| Ove Vold | Hywind/Statoil |
| Ole Stobbe | Ideol |
| Richard Trueman | Hartley Anderson |
| Ian Davies | Marine Scotland Science |
| David Pratt | Marine Scotland Policy |
| Paul Kirk | Marine Management Organisation |
| Rachael Plunkett | SMRU |
| Dougie Watson | The Crown Estate |
| Jess Campbell | The Crown Estate |
| Fraser Macdonald | FASTNET KE Fellow |
| Hina Bacai | SATAPPS CATAPULT |
| Liz Masden | UHI |
| Ian Campbell | UHI |
| Jørn Scharling Holm | DONG Energy |
| Jon Rees | CEFAS |

| Angus Vantoch-Wood | Carbon Trust |
|--------------------|---------------------------------|
| Cian Conroy | ORE Catapult |
| Zoë Crutchfield | Arup |
| Annie Linley | Independent |
| Guillaume Ardoise | Principle Power |
| Richard Wakefield | Atkins |
| Sarah Edwards | Xodus |
| Erica Knott | Scottish Natural Heritage |
| Kate Smith* | Natural Resources Wales |
| Alex Sansom | RSPB |
| Nick Dodson | Trinity house |
| John Watt | SFF |
| Malcolm Morrison | SFF |
| Christine Sams | National Oceanography Centre |
| Siobhan Browne | DECC (now DBEIS) |
| Marcus Thor | Hexicon |
| Jack Farnham | RES |

Appendix 2: Programme & Questions

Workshop to identify the environmental and consenting barriers to developing floating wind farms including innovative solutions.

Background

The UK potentially has a significant opportunity to continue its leading role in offshore wind farm development to progress to commercialising floating wind. Floating wind turbines have been proposed for many years, with ~30 different technologies in development internationally. They are seen as a cost effective solution to deploying in waters too deep for traditional technology, or where the seabed is unsuitable for fixed foundations, and a potential solution for accessing higher wind speeds further offshore. Demonstrator projects are in development in UK and overseas waters with the aim of deploying full scale commercial farms of floating wind farms in the near future.

Over the past five years, our understanding of the interactions between offshore renewable technologies (fixed wind turbines, wave and tidal devices) and environmental receptors has grown rapidly, and much of this information can be directly applied to predict the likely consequences of deploying floating wind structures offshore. However, there are also different and emerging environmental considerations specific to floating wind turbines, which need to be tackled and early engagement over the issues will be beneficial for both industry and regulators especially where innovation, R&D is needed.

Aims

The main aims of this workshop are to:

1. Identify the main consenting and environmental risks/barriers to the development of floating offshore wind farms at a demonstration and commercial scale

2. Identify the innovation and translational R&D needed to streamline and de-risk planning, environmental consenting and post consent monitoring for floating wind,

With this in mind the workshop will:

- Identify technologies, models and methods for environmental characterisation, impact assessment and monitoring which can be transferred from fixed wind, wave and tidal technologies and developed for floating wind farms,
- Identify the key new environmental knowledge gaps / innovation needs specific to development of floating windfarms, with focus on barriers to deployment and lowering the costs of environmental consenting and monitoring;
- Discuss potential emerging /innovative technologies and solutions for remote monitoring, data transmission and analysis, and how these might be taken forward and developed to benefit the industry.
- Identify cross disciplinary /organisational engagement of environmental scientists with engineers and economists necessary to facilitate best outcomes.

The workshop will be recorded and a report produced identifying main environmental and consenting risks to development of floating wind, new research needs, opportunities for translation of existing research outcomes (data, skills, insight), likely costs, potential projects and collaborators. The research needs will be prioritised in terms of their importance to contribute to facilitating deployment of floating wind.

Workshop Programme

The morning of talks will set the scene with different perspectives from developers, regulators and SNCBs – focussing on the real issues for floating wind – identified from recent experience whilst utilising the experience of the group to take a forward look and anticipate issues which may emerge in future.

The afternoon will consist of workshop round table sessions with all participants having the opportunity to rotate around all groups / tables. Each group will have a facilitator to provide synthesis at the very end of the afternoon.

A key challenge to participants will be to identify where integrated thinking between environmental scientists and design engineers can de risk future consenting.

| Time | e Topic Who Presenting | | | |
|---------------|--|--|--|--|
| 09:00 | Registration - Foyer of Victoria Quay | | | |
| 09:30 - 9:40 | Introductions and housekeeping Aims of the workshop | Sarah Keynes (NERC) Annie Linle Zoë Crutchfield | | |
| 09:40 - 10:00 | Scene Setting • What is status of technology • Foundations • Turbines • Anchoring Systems • Where different technologies have similarities • Operation & Maintenance • Overview of JIP | Cian Conroy (ORE Catapult) & Rhodri James (Carbon Trust) | | |
| 10:00 - 10:30 | Overview of consenting / environmental issues already encountered with reference to Hywind, Kincardine, HIE - Dounreay demonstration site, Principle Power, Japanese Site | Zoë Crutchfield / Angus Vantoch - Wood | | |
| 10:30 - 10:45 | Break | | | |
| 10:45 - 11:15 | Marine Scotland - What Research is required / issues encountered to date / a forward look at anticipated issues / needs | Ian Davies | | |
| 11:15 - 11:45 | Commercial Fisheries interaction with development of floating wind | John Watt | | |
| 11:45 - 12:15 | Existing Research & Development, Innovation and translation funding opportunities | Annie Linley | | |
| 12:15 - 12:30 | Explain afternoon session | | | |
| 12:30 - 13:30 | Lunch | | | |
| 13:30 - 16:00 | Workshop Session - Facilitators | Rhodri James, Cian Conroy, Annie Linley, Zoë Crutchfield, Fraser MacDonald | | |
| 16:00 - 17:00 | Feedback and way forward | | | |

PM - Workshop Sessions (All To Attend All Sessions)

Example Questions


- 1. What are the innovation needs / knowledge gaps with Floating Offshore Wind (participants challenged to really focus on these from recent experience of involvement in projects)
- 2. Main NEW planning, consenting and monitoring issues / knowledge gaps associated with floating wind
- 3. What are the possibilities and limitations to 're-using' sites that fixed foundations have abandoned?
- 4. Existing technologies/ models / methods needing innovation and development for environmental characterisation / predicting environmental impact of floating wind
- 5. Cross disciplinary / cross organisational engagement needed to stimulate appropriate funding calls and facilitate collaboration for innovation / R&D

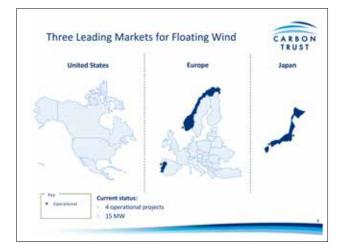
Workshop Outputs

The final output of the workshop will be a report of the day's proceedings together with a synthesis of the R&D innovation needs and opportunities for research translation for the floating wind industry, with a perspective informed by considering engineering design - environmental science jointly, and historical experience of fixed wind, wave and tidal energy deployment.

Appendix 3: Presentations







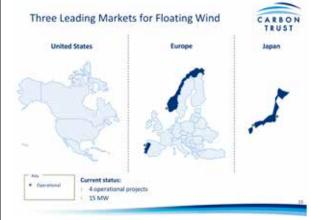




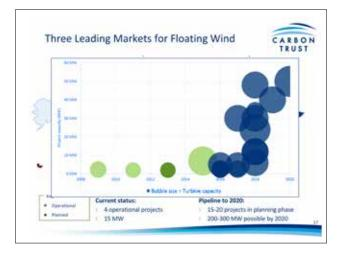


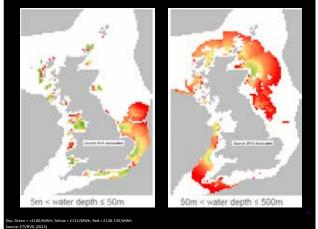










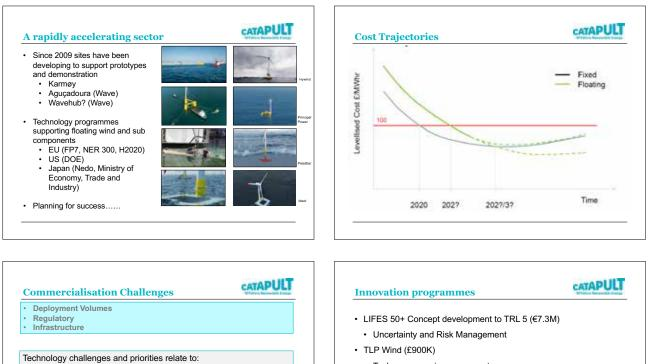




Innovate U

permission. The Carbon Trust enforces infringements of Its intellectual propert rights to the full extent permitted by Jukar. The Carbon Trust is a company limited by guarantee and registered in England and Wales under company number 4400230 with its registered office at 4th Floor Dorset House, Stamford Street, London SE1 9NT. Published in the UK: 2015. © The Carbon Trust 2015. All rights reserved.

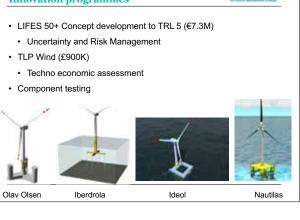




- · Wind turbine,
- Support structure,
- · Moorings and anchors,
- · Electrical infrastructure,
- Installation and maintenance,
- Design standards and tools.

| Cumul | ative Lea | rnings of Floating | CATAPULT |
|-----------------------------------|---------------|---|-----------------------------------|
| includ Greate | ing oil and g | ures build on experiences from as, fixed-bottom offshore wind ity for 'leaps' are in nascent or ind, | and shipbuilding. |
| | Nascent | A new technology or process is being used for the floating subst Learning is expected to happen rapidly on reaching commercial | |
| | | An established process is being applied in a new context. Learn will be balanced by experience from other sectors. | ing due to novelty of application |
| | | An established process or technology is being applied in the sar historical uses | ne or a similar context to its |

· A sub-system approach to each technology identifies areas for advancement



| Pyreiter. | Salar se even anime | System (Sub-August) Annuals | CONTRACTOR OF | a la comercia |
|------------------|--------------------------|---|---|---------------------------------------|
| Bruchosk Haspily | Samula Distante salar | Forey Dea Facuation Security Seal Facuation Memorical California Contrigo Catholic Research | Erropy Con Strapy Erro Strapy Erro Strapy Inc. | in Takin |
| foreiterenteren. | Excitation service | Neuroser Calls Releaser Anno Calls | States in | - |
| Datur Logang | Disarrig system | Moning (Maximy Sell, Mr.) Anchors: piles Factors? Tax system | Design Des | ang Anterpre ang Disepse Magant |
| | | | | |
| | | | | |

| CATAPU | Contact us | CATAPULI | ents | ind: Sub Compon | loating W |
|---|--|--|----------------------|---|-----------|
| ORE Catapult National Renewable Energy Cen Offshore House, Albert Street Blyth, Northumberland NE24 1LZ | ORE Catapult Inovo 121 George Street Glasgow G1 1RD | | Speet to Lond song 1 | | Ppendi |
| T +44 (0)1670 359 555 F +44 (0)1670 359 666 info@ore.catapult.org.uk | T +44 (0)333 004 1400 F +44 (0)333 004 1399 info@ore.catapult.org.uk | States States States States States States States Mark States States States States | | Parris Depresong Sin Assessment Project Wengarweit | |
| | ore.catapult.org.uk | | | Bank Fear and Pearson & Disepon | |
| | | | | | |
| | | | | | |
| | Floating Wind | | | - 10.35 | 10.15 - |

Overview of consenting / environmental issues

BIG FAT CAVEAT

Potential impacts from scoping opinions, various reports, own knowledge

- We (Zoe & Angus) don't necessarily think these impacts are significant or the areas we should be researching
- · We are trying to stimulate debate and discussion
- Good to rule issues out (retire them)
- Think worldwide



ARUP

EIA – What's normal?

environmental issues

- · Describe the Baseline desktop and data collection (if necessary)
- Consider impacts/effects
- Assessment of cumulative and in-combination impacts
- Construction
- OperationDecommissioning
- Both on and offshore potential impacts
- ----
- Mitigation measures proposed
- Monitoring an indication of the proposed monitoring.

AF

ARUP

Changes to EIA Regulations

- * Competent Experts must prepare the Environmental Report (no longer an ES)
- · Monitoring: monitoring for significant environmental effects & mitigation
- · Screening / Timeframe changes
- Health Impact Assessment Assessment of impacts of a proposed project on human health
- · Vulnerability to accidents and disasters
- · Better consideration of alternatives



• NEED TO FUTURE PROOF OUR RESEARCH

ARUP

Biological Environment

'It needs to be categorically established which species are present on and near the site, and where, before the application is considered for consent'*

> What Where

When

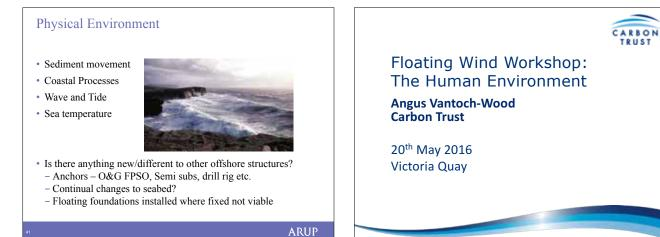
Why

Scale of required data collection?

Proportionality - Demo vs. Commercial

*MS Kincardine Offshore Wind Farm Scoping Opinion

ARUP



Floating Wind Foundations Onshore – Anything different?

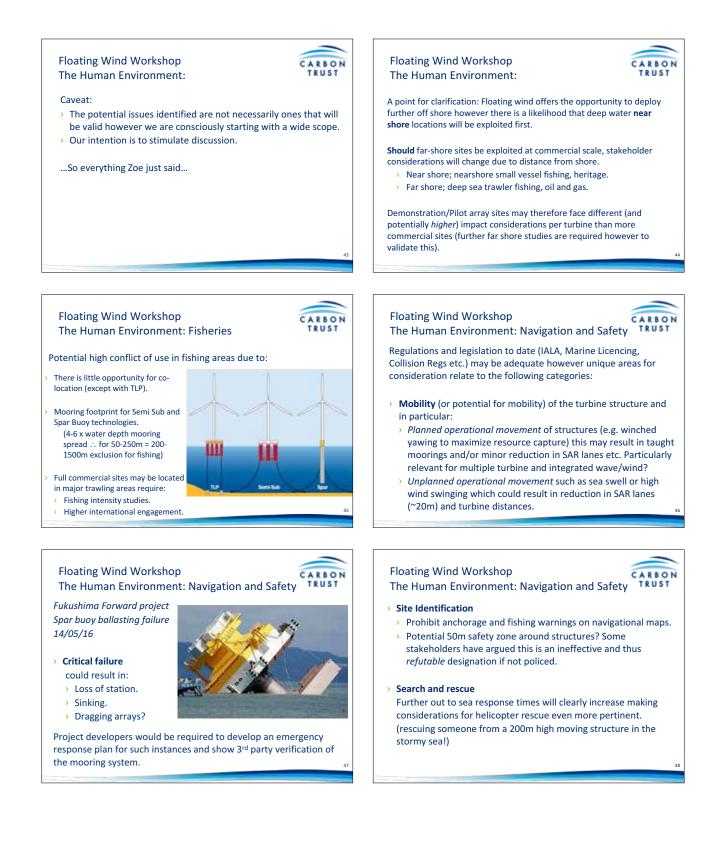
- Cable Landfall
- Onshore cables & connection to grid (poss. substation)
- Perhaps new, more remote locations different species
- Onshore construction sites different to fixed?


Biological Receptors – Full life cycle



ARUP









Marine Farm and Fertilization options? Fukushima Forward project

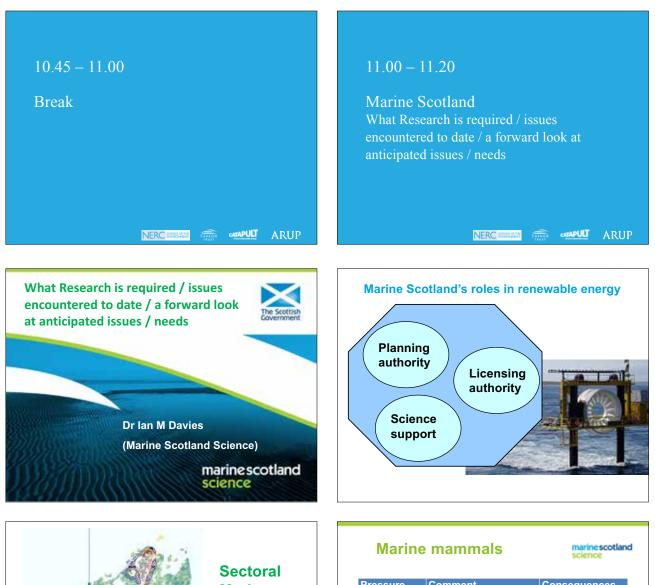
CARBON

TRUST



Friends of Floating Offshore Wind





Sectoral
Marine
DanningSectoral
Marine
DanningConstraint layer clipped
vlepth used to identify
potential floating turbine
ereas

| Marine mammals marinescotlar science | | |
|--------------------------------------|---|---|
| Pressure | Comment | Consequences for impact |
| Piling noise | Probably no piling | Reduced |
| Mooring lines | Entanglement or confusion risk to large mammals | Increased, but probably not important |
| Mooring lines | Ghost fishing | Increased. Significance not clear |

| Sea birds | | marine scotland science |
|----------------|--|---|
| Pressure | Comment | Consequences for impact |
| Collision | Vertical and horizontal movement of turbine head due to wave action, tide, etc.), and this may not be taken into account in current modelling. Blade clearance height above sea level may be lower than possible for fixed bases. | Consequences not clear |
| Displacement | Likely to displace birds, as fixed wind. Scale of effect may depend on turbine spacing | Unlikely to change? |
| Barrier effect | May depend on turbine spacing | Unlikely to change? Multiple devices on one structure may alter power extraction density |
| Location | In time, would be further offshore, lower breeding bird densities | Probably reduced, although demo sites tend to be close to shore |

| S | eabed | marine scotland science |
|----------------------------|---|---|
| Pressure | Comment | Consequences for impact |
| New habitat | Reef effect and colonisation potential | Decreased |
| Habitat disturbance | Physical interaction with seabed | Probably reduced, certainly less than gravity bases |
| De facto protected area | Reduced fishing pressure in the wind farm | Reduced |
| Habitat disturbance | Offshore sites will probably require longer cable routes to shore | Increased |

| Fish marine scotlar science | | |
|---------------------------------|--|---|
| Pressure | Comment | Consequences for impact |
| Mooring lines | Ghost fishing | Increased. Significance not clear |
| New habitat | Reef effect and colonisation potential | Decreased |
| Power transmission cables | Emf from cables in mid-water | Increased, but significance not clear |
| Piling noise | Probably no piling | Reduced |

| Physical processes | | |
|--------------------|---|---|
| Pressure | Comment | Consequences for impact |
| Currents | No foundations, less interaction | Reduced |
| Waves | Energy extraction from wind | No change? May be dependent on turbine spacing (power extraction density) |
| Mixing | Reduced vertical mixing, nutrient recycling and primary production | |

| Pressure Comment Consequences for impact Exclusion Spread of anchors and mooring lines Increased Entanglement Loss of fishing gear Increased De facto protected area Reduced fishing pressure in the wind farm, refuge effect Decreased ? | Fi | shing | marine scotland science |
|---|----------------------------|--|----------------------------|
| Entanglement Loss of fishing gear Increased De facto Reduced fishing pressure in Decreased ? | Pressure | Comment | |
| De facto Reduced fishing pressure in Decreased ? | Exclusion | | Increased |
| | Entanglement | Loss of fishing gear | Increased |
| | De facto protected area | Reduced fishing pressure in the wind farm, refuge effect | Decreased ? |

| Othe | r matters | marine scotland science |
|----------------------|--|---|
| Pressure | Comment | Consequences for impact |
| Disturbance | Faster and simpler installation, less traffic, less time, less disturbance | Reduced |
| Visual impact | In time, would be further offshore, less visual impact from shore | Reduced |
| Navigation risk | Presence of new offshore structures | No change? May be dependent on turbine spacing (power extraction density) |
| Structural integrity | Uncertainty about survivability of structures. Knowledge available from oil industry | Increased |

Key questions

marinescotland

- Interactions with fishing industry
- Bird collision modelling
- Structural integrity, TPV, etc
- Consequences of turbine density at commercial scale
- Emf from cables in water column
- Alterations to mixing rates


11.20 - 11.45


Implications for Commercial Fisheries

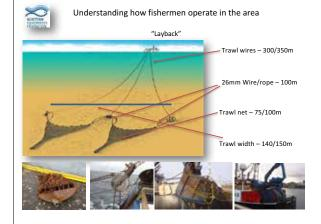


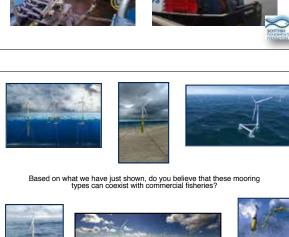


NERC BRIEFER CATAPULT ARUP






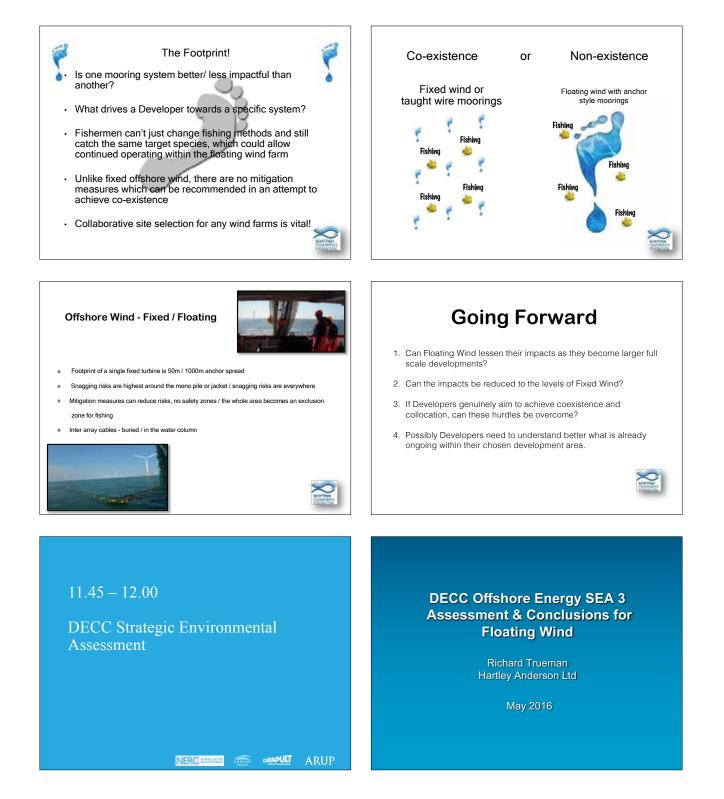




Understanding how fishermen operate in these areas







DECC SEA Programme

- Commenced in 1999 SEA for oil and gas licensing
- Series of SEAs around the UKCS
- R2 Wind SEA (2003)
- OESEA (2009) oil and gas, gas storage and offshore wind
- OESEA2 (2011) oil & gas, offshore wind, wave and tidal stream, gas and carbon dioxide storage
- OESEA3 (2016) as for OESEA2 but includes tidal range



Draft plan/programme - offshore wind

- To enable further offshore wind farm leasing in the relevant parts of the UK Exclusive Economic Zone and the territorial waters of England and Wales to contribute to the achievement of UK renewable energy targets and longer term decarbonisation goals. The technologies covered include turbines of up to 15MW capacity and tethered turbines in waters up to 200m.
- The Scottish Renewable Energy Zone and the territorial waters of Scotland and Northern Ireland are not included in this part of the plan/programme.

Purpose of OESEA 3

- Consider the environmental implications (including spatial issues) of licensing/leasing for the various elements of the draft plan/programme and its reasonable alternatives
- Inform the UK Government's decision
- Provide routes for public and stakeholder participation in the process

Offshore wind – prospective areas (OESEA3)

- Fixed foundations water depths of <60m
- tethered turbines water depths of 50-200m
- Potential deployment area for tethered turbines - within 100km of coast, average wind speeds >9ms⁻¹ and water depth >50m (Wood *et al.* 2013*).
- Indicative only as range of other factors (e.g. grid access, proximity to ports) determine location



Offshore wind –prospective areas (UKCS)



Wind resource and current wind farm status

- Average wind speed (m/s) at 110m, 1984-2014 (TCE 2015 dataset)
- UK offshore wind generation capacity in planning (3.07GW), consented or under construction (14.46GW) and operational (5.01GW)

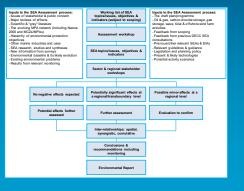


Indicative operational dates and target installed capacities for UK wind farm zones





OESEA3 Assessment process



Floating wind demonstration projects

- Within the currency of this SEA (5 years), expected that most commercial proposals will be for fixed foundation wind farms, with tethered turbines continuing to be demonstrated for commercial deployment in the 2020s.
 - Hywind Scotland Pilot Park five 6MW Hywind devices 30km off the coast of Peterhead (granted lease)
 - Dounreay Tri Floating Wind Demonstration Project two 4-8MW turbines 6-9km off Dounreay (pre-application scoping stage),
 - Kincardine offshore wind farm eight 6MW semi-submersible turbines located approximately 15km offshore from Aberdeen (in planning)
 - PelaStar demonstrator to be installed at WaveHub off Cornwall (not proceeding).

Key receptors and sources of potentially significant effect with respect to offshore wind

| Biodiversity, habitats, flora & fauna |
|--|
| Physical damage to biotopes from infrastructure construction, vessel/rig anchoring |
| Behavioural and physiological effects on marine mammals, birds and fish associated with construction phase noise |
| The introduction and spread of non-native species |
| Behavioural disturbance to fish, birds and marine mammals from physical presence of infrastructure and support activities |
| Collision risks to birds and marine mammals |
| Collision risks to bats |
| Barriers to movement of birds |
| Geology & soils |
| Physical effects of anchoring and infrastructure construction (including cables) on seabed sediments and geomorphological features (including scour) |
| Landscape & seascape |
| Potential effects of development on seascape including change to character (interactions between people (and their activities) and places (and the natural and cultural processes that shape them |
| Other users of the sea, material assets (infrastructure, and natural resources) |
| Interactions with fishing activities (exclusion, displacement, gear interactions, "sanctuary effects") |
| Other interactions with shipping, military, potential other marine renewables and other human uses of the offshore environment |

Constraint mapping to inform OESEA3

- Indicative spatial constraints mapping used to highlight potential areas which may be more constrained for marine renewables.
- Provides a snapshot of the current situation as some of the constraints listed are likely to change over time (e.g. changes to aggregate licence areas, oil and gas decommissioning etc.).
- List of constraints not comprehensive as some don't lend themselves to easy spatial analysis (e.g. fishing) but these covered elsewhere in the SEA.

Constraint mapping to inform OESEA3

| rd constraints: likely to definitively and nsistently exclude development | Additional const not definitively e subject to furthe dialogue and mit | |
|---|---|--|
| eas subject to lease by The Crown Estate for shore wind, wave or tidal energy. | | |
| gregates licence and application area | Natura 2000 sites draft | |
| gregate exploration and option areas. | Marine Conservat | |
| tive offshore marine cables and pipelines: Om buffer | MoD PEXAs: othe NATS radar areas | |
| and gas infrastructure: 500m buffer resenting safety zones (surface and psurface) | Navigation: MCA comprehensive as | |
| and gas infrastructure: 6nm buffer | unpublished ORE Helicopter Main R | |
| O vessel routeing measures | | |
| D PEXAs: selected danger areas | Offshore mine lea | |
| vigation: Primary Navigation Routes 1 NR1) with 1nm buffer | Gas storage and (| |
| otected wrecks | OWF: Agreements | |
| | Indicative recreati | |

Ha con Are offs Agg Act 500 Oil rep sut Oil IM0 Na (Ph

Additional constraints: presume against, but not definitively exclude development, e.g. subject to further assessment, developer dialogue and mitigation Natura 2000 sites: designated, candidate, possible, draft Marine Conservation Zones MoD PEXAs: other areas. NATS radar areas Navigation: MCA 'siting potential with comprehensive assessment' areas (draft and unpublished ORE12 areas) Helicopter Main Routes (HMRs) Offshore mine lease areas Gas storage and CCS lease areas

ction, vessel/rig anchoring

Constraint mapping to inform OESEA3



Seabed area remaining after removal of hard constraints (km²) Regional Sea 6*

Areas in Regional Sea 1 may be preferred for tethered devices compared to Regional Sea 4 due to reduced technical and cost constraints including distance to shore and calmer metocean conditions.

Constraint mapping to inform OESEA3



Conclusions

- potential projects in the pipeline, no significant environmental effects at a strategic level likely over the lifetime of OESEA3.
- · OESEA3 will be periodically reviewed by DECC in the context of new information on technologies, effects, or plan/programme status which will cover any rapid commercial development of floating wind within the lifetime of the SEA.

Relevant recommendations

- Whilst recognising that individual projects will be assessed on a case by case basis through the relevant planning process, developments (individually or cumulatively) should aim to:

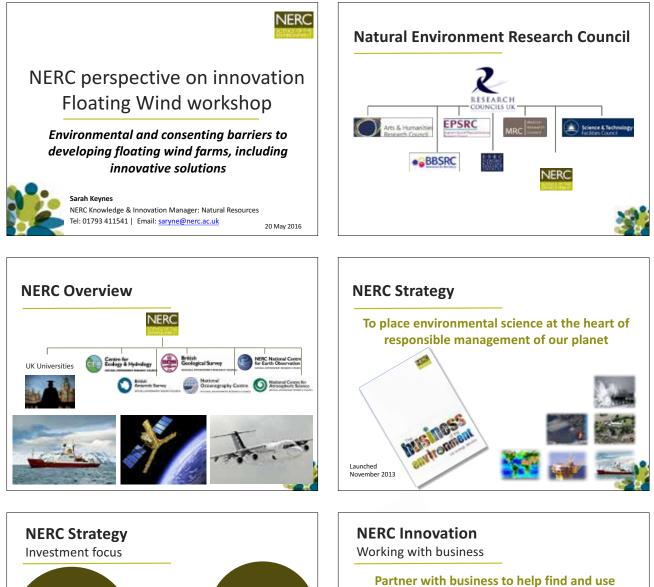
 avoid impingement on major commercial navigation routes where this could significantly increase collision risk to lead to appreciably longer transit times;
 avoid occupying recognised important fishing grounds in coastal or offshore areas (where this would prevent or significantly impede sustainable fisheries);
 avoid ofference with civilian availation operations persease to ensure aviation safety.


 - consequence of detendration in Valued attributes such as landscape, tranquility, and biodiversity, explore opportunities for co-location which could mitigate potential spatial conflicts with existing users.

Thank you

12.00 - 12.20

Existing Research & Development Future Funding Opportunities for Innovation and Translation





NIC

envtronment

http://www.nerc.ac.uk/b

environmental science they need

• Understand needs: How can science,

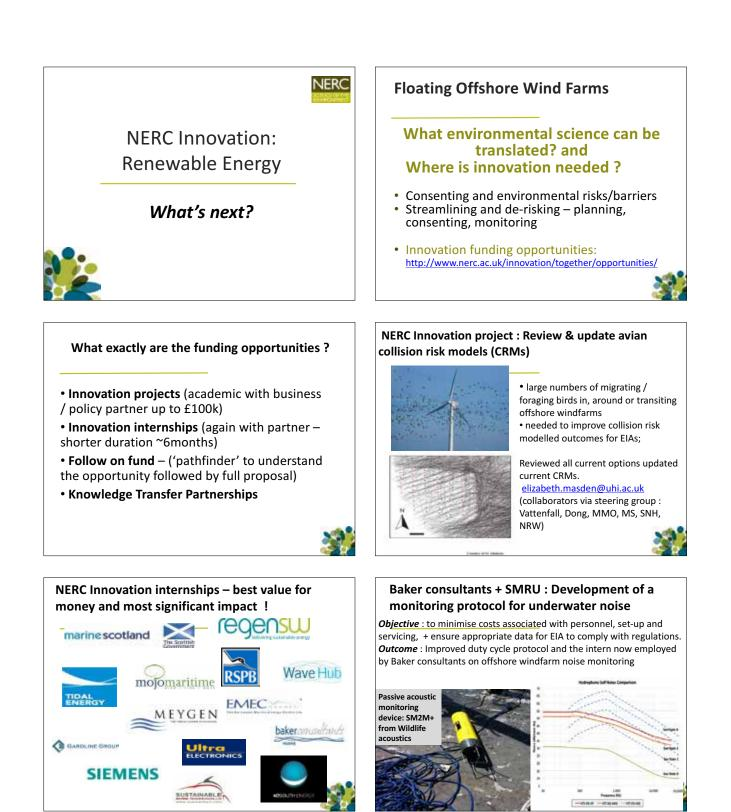
knowledge & evidence help business?

Broker access: to data, expertise and skills
Translate existing research: Develop

innovative tools, approaches & solutions

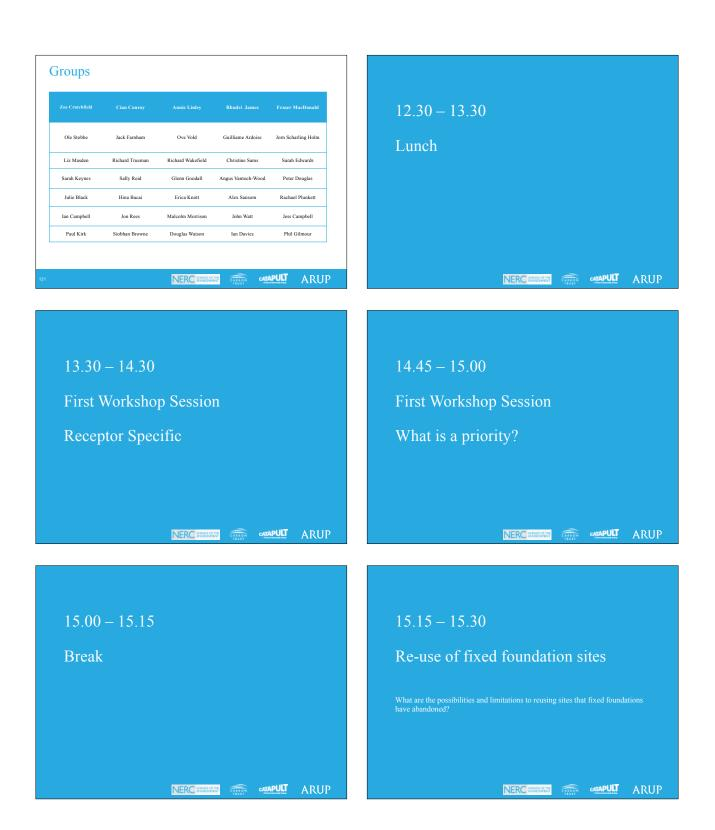
needed

· Co-design research: where new knowledge is





47





For further information please contact:

Sarah Keynes Knowledge & Innovation Manager: Natural Resources | NERC

Polaris House North Star Avenue Swindon SN2 1EU

t+44 (0) 1793 411541 e saryne@nerc.ac.uk

www.nerc.ac.uk

Zoë Crutchfield

Marine Environment Leader | ARUP

Scotstoun House South Queensferry Edinburgh EH30 9SE

t+44 (0) 131 331 1999 e zoe.crutchfield@arup.com

www.arup.com









